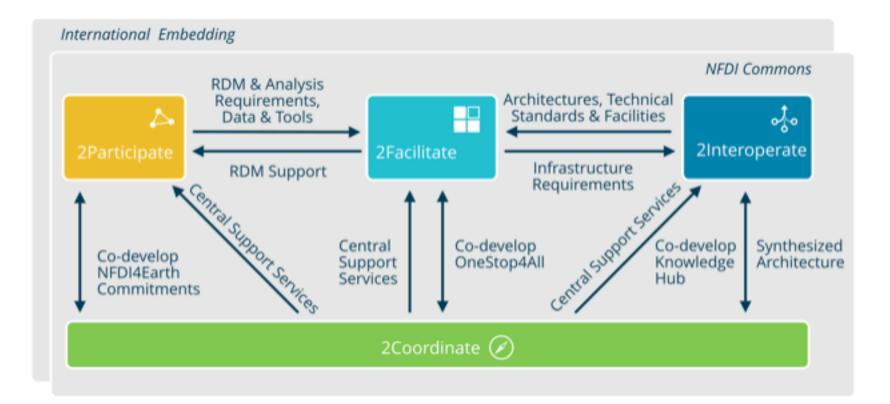
# **The NFDI4Earth Distributed User Support Network** Data Science Symposium, Bremen, 5.4.2024

Hela Mehrtens, Klaus Getzlaff, Sören Lorenz

GEOMAR Helmholtz Centre for Ocean Research, Kiel

# **NFDI4Earth structure**

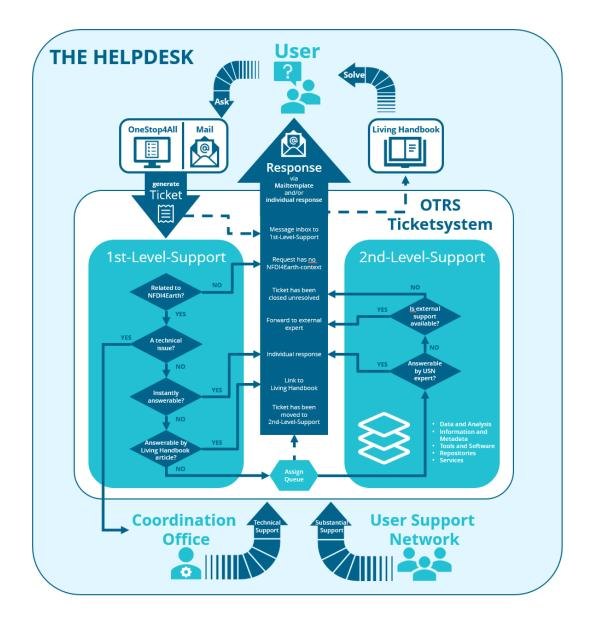




Major interactions between the NFDI4Earth task areas – their embedding via NFDI Commons and international networks is indicated by grey boxes.



## At the User Support Network (USN) *real people* interact with researcher to facilitate use of NFDI4Earth services.





### **Current service**

- 8 partner institutions
- Different Earth System Science disciplines
- Connected to local research data management teams
- Helpdesk Ticket System to collect and dispatch questions and solutions

#### NFDI4Earth

# NFDI4Earth User Support Network

## **Support Categories**

- Repositories
- Information and Metadata
- Tools and Software
- Services
- Data and Analysis

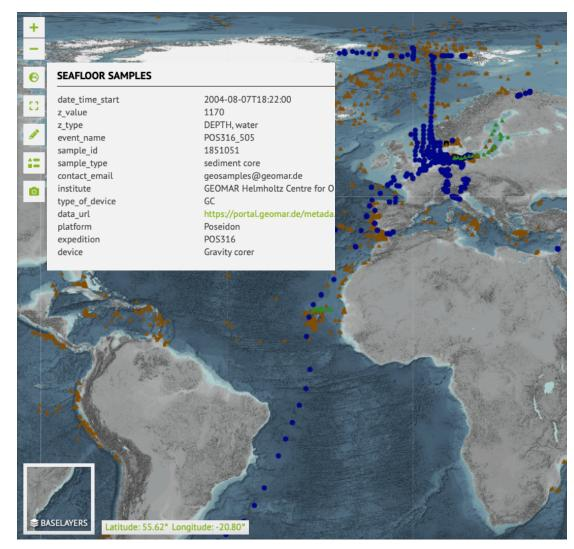






## **Support Categories**

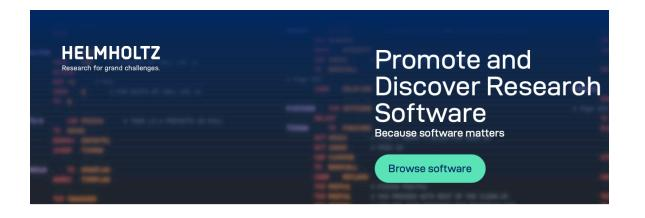
- Repositories
- Information and Metadata
- Tools and Software
- Services
- Data and Analysis





## **Support Categories**

- Repositories
- Information and Metadata
- Tools and Software
- Services
- Data and Analysis



Software Spotlights The latest outstanding software product developed in Helmholtz.



## **Support Categories**

- Repositories
- Information and Metadata
- Tools and Software
- Services
- Data and Analysis

### **Datenmanagement Services**

∢	Publikation & Archivierung von Forschungsdaten & -software
€	Datenmanagementplan
€	Beratung & Workshops zu Forschungsdatenmanagement
€	Austausch und Versionierung von Forschungsdaten & -software
€	Digitale Probenregistrierung
€	Datenflüsse
€	FAIRe Video- und Bilddaten
€	High Performance Computing (HPC)



### **Support Categories**

- Repositories
- Information and Metadata
- Tools and Software
- Services
- Data and Analysis



### Research data Here you find an overview on public GEOMAR research data

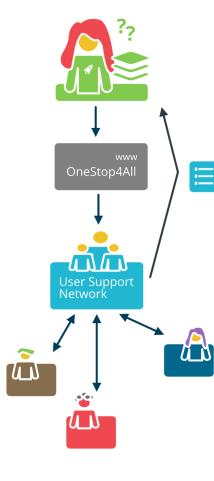


### **Extend the network**

- DAM: include data management experts
- DataHUB: use services, standards and platforms
- Connect to other NFDI helpdesks and federal networks (Landesinitiativen)

# **NFDI**<sub>4</sub>Earth **User Support Network**





### We are operational



### https://nfdi4earth.de/ helpdesk

#### The NFDI4Earth Helpdesk

	Subject * Wrap up the reason for contacting us
	Category Set a category ~
	Name * Enter your full name
Looking for information or help?	Email *
Just get in touch with us!	Institution
our request goes to the members of the <b>NFDI4Earth Helpdesk</b> nd will be picked up by the person	Enter your institution Message *
with the greatest expertise on the particular topic.	Describe in detail why you are contacting us
	<i>li</i> .
	Send

#### We create content

Frequently asked questions (FAQ)

Please find below a list of all FAQs compiled by the NFDI4Earth User Support Network.

Research Data Management

- How can I publish my data?
   What are the FAIR principles?
- What are the FAIR principles?
  What is a research data management plan
- How do I cite research data correctly?
   Why does publishing data in FAIR repositories take so long compared to Zenodo?
- Why does publishing data in FAIR repositories take so long compared to Zer
   What license should I use for publishing my data?
- What are metadata, and why is it important to add metadata
- What is a DOI? Or a PID?
   How can I find a suitable repository for my data?
- How can him a solicitie repository for my data r
   How do I decide which data I should keep and archive and which I can delete?
- What is the difference between storing, publishing and long-term storage of/archiving research

#### NFDI4Earth

- What is NFDI4Earth?
- What does the NFDI4Earth offer?
   How can I contribute to the NFDI4Earth?
- Where does the content in the NFDI4Earth come from

We connect

 FDM-Landesinitiativen
 Ofdi

 Community Workshop

 Vernetzung der FDM-Helpdesks



Vernetzung der lokalen FDM-Servicestellen mit den Helpdesks der NFDI-Konsortien

# Thank you



